STATEMENT OF INFORMATION

10/11 LOWER GORDON STREET, KORUMBURRA, VIC 3950 PREPARED BY SCOTT MCKENZIE, ALEX SCOTT KORUMBURRA





STATEMENT OF INFORMATION

Section 47AF of the Estate Agents Act 1980



\$213,000 to \$235,000

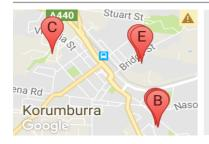
Indicative Selling Price

For the meaning of this price see consumer.vic.au/underquoting

Price Range:

Provided by: Scott McKenzie, Alex Scott Korumburra

MEDIAN SALE PRICE



KORUMBURRA, VIC, 3950

Suburb Median Sale Price (Unit)

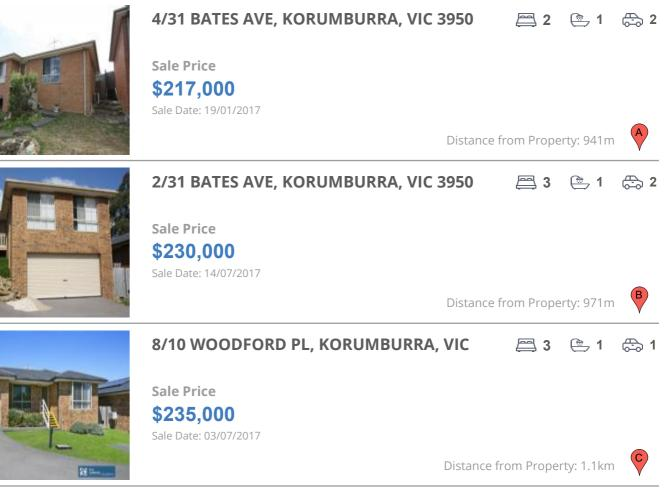
\$232,500

01 April 2017 to 30 September 2017

Provided by: pricefinder

COMPARABLE PROPERTIES

These are the three properties sold within five kilometres of the property for sale in the last 18 months that the estate agent or agent's representative considers to be most comparable to the property for sale.



This report has been compiled on 07/12/2017 by Alex Scott Korumburra. Property Data Solutions Pty Ltd 2017 - www.pricefinder.com.au

© The State of Victoria. The State of Victoria owns the copyright in the Property Sales Data and reproduction of the data in any way without the consent of the State of Victoria will constitute a breach of the Copyright Act 1968 (Cth). The State of Victoria does not warrant the accuracy or completeness of the information contained in this report and any person using or relying upon such information does so on the basis that the State of Victoria accepts no responsibility or liability whatsoever for any errors, faults, defects or omissions in the information supplied.











4 COAL CREEK RD, KORUMBURRA, VIC 3950 🛛 🚝 3 🗁 1 🚓 2

3/31 BATES AVE, KORUMBURRA, VIC 3950

Sale Price \$220,000 Sale Date: 01/07/2017

Distance from Property: 931m

5/11 LOWER GORDON ST, KORUMBURRA, VIC 📇 3 🕒 1 😓 2



Sale Price \$224,000 Sale Date: 01/12/2016

Distance from Property: 42m

📇 3 🔄 1 😓 2



Sale Price \$218,000 Sale Date: 13/07/2016

Distance from Property: 958m



(D)

This report has been compiled on 07/12/2017 by Alex Scott Korumburra. Property Data Solutions Pty Ltd 2017 - www.pricefinder.com.au

© The State of Victoria. The State of Victoria owns the copyright in the Property Sales Data and reproduction of the data in any way without the consent of the State of Victoria will constitute a breach of the Copyright Act 1968 (Cth). The State of Victoria does not warrant the accuracy or completeness of the information contained in this report and any person using or relying upon such information does so on the basis that the State of Victoria accepts no responsibility or liability whatsoever for any errors, faults, defects or omissions in the information supplied.

Statement of Information Single residential property located outside the Melbourne metropolitan area

Sections 47AF of the Estate Agents Act 1980

Property offered for sale

Address Including suburb and postcode 10/11 LOWER GORDON STREET, KORUMBURRA, VIC 3950

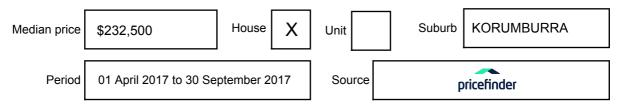
Indicative selling price

For the meaning of this price see consumer.vic.gov.au/underquoting

Price Range:

\$213,000 to \$235,000

Median sale price



Comparable property sales

These are the three properties sold within five kilometres of the property for sale in the last 18 months that the estate agent or agent's representative considers to be most comparable to the property for sale.

Address of comparable property	Price	Date of sale
4/31 BATES AVE, KORUMBURRA, VIC 3950	\$217,000	19/01/2017
2/31 BATES AVE, KORUMBURRA, VIC 3950	\$230,000	14/07/2017
8/10 WOODFORD PL, KORUMBURRA, VIC 3950	\$235,000	03/07/2017
4 COAL CREEK RD, KORUMBURRA, VIC 3950	\$220,000	01/07/2017

5/11 LOWER GORDON ST, KORUMBURRA, VIC 3950	\$224,000	01/12/2016
3/31 BATES AVE, KORUMBURRA, VIC 3950	\$218,000	13/07/2016